

STAFF REPORT

File No.: GL-RZ-2021.2 (Matheson-

Bairstow)

DATE OF MEETING: July 8, 2025

TO: Galiano Island Local Trust Committee

FROM: Kim Stockdill, Island Planner

Southern Team

COPY: Robert Kojima, Regional Planning Manager

SUBJECT: District Lot 86 Rezoning Application – Staff Report

Location: District Lot 86 Galiano Island Cowichan District

RECOMMENDATIONS

1. That Galiano Island Local Trust Committee Bylaw No. 292, cited as "Galiano Island Official Community Plan Bylaw No. 108, 1995, Amendment No. 1, 2024" be read a first time.

- 2. That Galiano Island Local Trust Committee Bylaw No. 293, cited as "Galiano Island Land Use Bylaw No. 127, 1999, Amendment No. 1, 2024", be read a first time.
- 3. That the Galiano Island Local Trust Committee has reviewed the Islands Trust Policy Statement Directives Only Checklist and determined that Bylaw Nos. 292 and 293 are not contrary to or at variance with the Islands Trust Policy Statement.
- 4. That the Galiano Island Local Trust Committee request covenants under Section 219 of the Land Title Act from the applicant for GL-RZ-2021.2 (Matheson-Bairstow) for sustainable forestry and development control and designate the Chair of the Local Trust Committee to sign the covenant for the rezoning application prior to final adoption consideration.
- That the Galiano Island Local Trust Committee request staff to schedule a Community Information Meeting and Public Hearing for Bylaw Nos. 292 and 293 upon receipt of draft covenants and a groundwater assessment report.

REPORT SUMMARY

The purpose of this staff report is to present the Galiano Island Local Trust Committee (LTC) with draft Bylaw Nos. 292 and 293, review consistency with the Islands Trust Policy Statement, require covenants as a condition prior to bylaw adoption, and schedule a Public Hearing for rezoning application GL-RZ-2021.2 (Matheson-Bairstow).

BACKGROUND

At the February 11, 2025 Galiano Island LTC meeting, staff provided the LTC with a <u>staff memorandum</u> outlining the status of the application and the application requirements for the applicants.

ANALYSIS

Islands Trust Policy Statement

The proposal appears consistent with the following Islands Trust Policy Statement (ITPS) policies:

CONSISTENT	No.	DIRECTIVE POLICY		
	3.1	Ecosystems		
✓	3.1.3	Local Trust Committees and Island Municipalities shall, in their official community plans and regulatory bylaws, address the identification and protection of the environmentally sensitive areas and significant natural sites, features and landforms in their planning area.		
	4.2	Forests		
✓	4.2.6	Local Trust Committees and Island Municipalities shall, in their official community plans and regulatory bylaws, address the need to protect the ecological integrity on a scale of forest stands and landscapes.		
1	4.2.7	Local Trust Committees and Island Municipalities shall, in their official community plans and regulatory bylaws, address the retention of large land holdings and parcel sizes for sustainable forestry use, and the location and construction of roads, and utility and communication corridors to minimize the fragmentation of forests.		
	4.4	Freshwater Resources		
✓	4.4.2	Local Trust Committees and Island Municipalities shall, in their official community plans and regulatory bylaws, address measures that ensure neither the density nor intensity of land use is increased in areas which are known to have a problem with the quality or quantity of the supply of freshwater, water quality is maintained, and existing, anticipated and seasonal demands for water are considered and allowed for.		
	5.2	Growth and Development		
✓	5.2.5	Local Trust Committees and Island Municipalities shall, in their official community plans and regulatory bylaws, address means for achieving efficient use of the land base without exceeding any density limits defined in their official community plans.		
	5.6	Cultural and Natural Heritage		
✓	5.6.3	Local Trust Committees and Island Municipalities shall, in their official community plans and regulatory bylaws, address the preservation and protection of the heritage value and character of historic coastal settlement patterns and remains.		

Official Community Plan

Draft bylaw No. 292 would amend the Galiano Island Official Community Plan (OCP) No. 108 by re-designating portions of the subject property from *Forest* to *Nature Protection, Park* and *Rural Residential*. In addition, the following new policy will be added to the Rural Residential section:

"For the properties described as District Lot 86, Galiano Island, Cowichan District, zoning shall establish a minimum average parcel area of 38 hectares, with a minimum average subdivision parcel area as low as 2 hectares (5 acres) on the Rural Residential designated portion of the lands and 20 hectares (49 acres) on the Forest designated portion of the lands, applicable only if the landowner provides land to be transferred to the Province of British Columbia, Penelakut Tribe, the Capital Regional District or other transferees designated in the Land Use Bylaw amendment, to be used for conservation, ecosystem protection, public parkland, community forest, or trails. Approval of any such rezoning shall be subject to the following conditions:

- the area of land to be transferred shall include all of the land designated Nature Protection and Park;
- ii) incorporation of a siting plan into the Land Use Bylaw identifying the location and area of the residential home plate, including driveways, on each lot in the proposed subdivision, sited in a manner that avoids sensitive ecosystems and hazardous lands, and minimizes extension of services; and

iii) the registration of a s. 219 covenant granted to the LTC which restricts the layout and area of the future lots to provide for the contiguous clustering of lots in a manner that protects the integrity of forest ecosystems, surface water and groundwater supplies and minimizes the impact of residential services such as roads."

Land Use Bylaw

Draft Bylaw No. 293 would amend the Galiano Island Land Use Bylaw (LUB) No. 108 by rezoning the property from the *Forest 1* zone to the following zones:

- Forest 3
- Rural Residential (e)
- Nature Protection
- Park

The draft LUB bylaw also attaches a site plan delineating developable areas for the *Rural Residential (e)* and *Forest 3* zoned portions of the lot.

Terms of Reference

As outlined in the Terms of Reference issued to the applicant in 2021, the applicants will continue to work on or have provided the following to the LTC:

- An <u>updated site plan</u> outlining the developable areas completed
- Geotechnical Assessment if 'developable areas' are located within Development Permit Area 7 –
 Moderate Steep Slope staff to overlay new site plan with DPA layer
- Groundwater Report parameters of the report will be determined by the Islands Trust Senior
 Freshwater Specialist and planning staff. Report to be completed prior to scheduling of Public Hearing
- Septic Disposal Report to confirm septic viability, and to provide a site plan showing the existing and proposed septic areas for those lots where zoning permits a residential use. Report to be completed prior to scheduling of Public Hearing
- Baseline/Ecological Overview Report completed and to be reviewed by Islands Trust Biologist
- Sustainable Forestry Covenant to register a Section 219 covenant on title for the proposed Forest 3 zoned portion of the lot. Covenant to be registered on title of parent parcel prior to bylaw adoption
- Other Section 219 Covenants:
 - Development Control Covenant(s) covenant(s) to include recommendations of the geotechnical assessment (if required), groundwater report, well monitoring conditions, ecological overview report, Site Plan, land transfer information (road portion and west lot portion), restriction on use or occupancy of dwellings until land is successfully transferred, sale of RR1 lot to be donated to a non-profit affordable housing society, and subdivision clause (owner must subdivide in accordance to attached site plan)
 - Covenant to be registered on title of parent parcel prior to bylaw adoption
 - There may be two Development Control Covenants; one permanent covenant which stays on the property title for each lot in perpetuity, and another temporary covenant which may be discharged once all clauses in the covenant are satisfied

Emergency Access

Schedule 'C' of the Galiano Island Official Community Plan (OCP) Road Network Plan identifies the existing easement access that bisects District Lots 85 and 86 (south to north) as a *proposed highway*. Staff will refer the draft bylaws and the requirement for a Statutory Right of Way for emergency access to the Capital Regional District and the Fire Department for review.

CONSULTATION

Statutory Requirements

In accordance with regular statutory requirements, a public hearing is required for rezoning applications that require an amendment to the Official Community Plan (OCP). It is also standard practice to hold a Community Information Meeting (CIM) prior to the public hearing.

Staff recommend waiting until all required documents from the application, as outlined in the Terms of Reference (TOR), have been received before scheduling a public hearing for the bylaws. Once the documents have been received and reviewed by staff and the Local Trust Committee (LTC), staff will schedule a CIM and public hearing. A motion to schedule the CIM and public hearing can be found as Recommendation No. 5.

Referrals for both bylaws will be sent to First Nations and agencies following the July 8, 2025 LTC meeting.

First Nations

Staff have identified the following First Nations for bylaw referral based on the Province's database:

- Cowichan Tribes
- Halalt First Nation
- Lyackson First Nation
- Pauquachin First Nation
- Penelakut Tribe
- Semiahmoo First Nation
- Snuneymuxw First Nation
- Stz'uminus First Nation
- Ts'uubaa-asatx Nation (Lake Cowichan)
- Tsartlip First Nation
- Tsawout First Nation
- Tsawwassen First Nation
- Tseycum First Nation

Agencies

Staff have identified the following agencies for bylaw referral; the LTC may direct staff to include other agencies not listed. The LTC may also choose to refer the proposal to the Galiano Island Advisory Planning Commission.

- WSANEC Leadership Council
- Coast Salish Peoples of Galiano
- Georgeson Family
- Ministry of Transportation and Transit
- Ministry of Housing & Municipal Affairs
- Ministry of Environment and Parks
- Island Health
- Capital Regional District Regional Parks and Community Services
- CRD, Planning and Protective Services, Building Inspection
- Galiano Island Parks and Recreation Commission
- Galiano Island Fire Rescue North Department
- Mayne Island Local Trust Committee
- Thetis Island Local Trust Committee
- Salt Spring Island Local Trust Committee

Rationale for Recommendation

Based on the foregoing, the recommendations on page 1 is supported as:

- The application is reasonable as proposed and would be consistent with the OCP upon adoption of the OCP amendment Bylaw No. 292
- Giving First Reading to the bylaws would allow for next steps in the process to proceed

ALTERNATIVES

The LTC may consider the following alternatives to the staff recommendation:

1. Request further information

The LTC may request further information prior to making a decision. If selecting this alternative, the LTC should describe the specific information needed and the rationale for this request.

Resolution:

That the Galiano Island Local Trust Committee request that the applicant submit to the Islands Trust

2. Send Rezoning Application to the Galiano Advisory Planning Commission

Resolution:

That the Galiano Island Local Trust Committee refer rezoning application GL-RZ-2021.2 (Matheson-Bairstow) to the Galiano Advisory Planning Commission for the following purpose(s)

____·

3. Deny the application

The LTC may deny the application.

Resolution:

That the Galiano Island Local Trust Committee proceed no further with application GL-RZ-2021.2 (Matheson-Bairstow).

NEXT STEPS

If the LTC agrees with staff's recommendation, staff will:

- Work with applicant to assist with required documents
- Draft covenants

Submitted By:	Kim Stockdill, Island Planner	June 25, 2025
Concurrence:	Robert Kojima, Regional Planning Manager	June 26, 2025

Attachments:

- 1. Proposed Bylaw No. 292
- 2. Proposed Bylaw No. 293
- 3. ITPS Bylaw Nos. 292 & 293

DRAFT

GALIANO ISLAND LOCAL TRUST COMMITTEE BYLAW NO. 292

A BYLAW TO AMEND GALIANO ISLAND OFFICIAL COMMUNITY PLAN BYLAW NO. 108, 1995

The Galiano Island Local Trust Committee in open meeting assembled enacts as follows:

1. CITATION

This Bylaw may be cited for all purposes as "Galiano Island Official Community Plan Bylaw No. 108, 1995, Amendment No. 1, 2024".

2. SCHEDULES

Galiano Island Official Community Plan Bylaw No. 108, 1995 is amended as shown on Schedule 1, attached to and forming part of this bylaw.

3. SEVERABILITY

If any provision of this Bylaw is for any reason held to be invalid by a decision of any Court of competent jurisdiction, the invalid provision must be severed from the Bylaw and the decision that such provision is invalid must not affect the validity of the remaining provisions of the Bylaw.

CHAIR		SECRETARY		
ADOPTED THIS		DAY OF		20
		DAY OF		20
APPROVED BY THE MINISTER OF MU	JNICPAL AFFAIRS	THIS		
		DAY OF	- 	20
APPROVED BY THE EXECUTIVE COM	MITTEE OF THE IS	SLANDS TRUST 1	HIS	
READ A THIRD TIME THIS		DAY OF		20
READ A SECOND TIME THIS		DAY OF		20
PUBLIC HEARING HELD THIS		DAY OF		20
READ A FIRST TIME THIS		DAY OF		20

GALIANO ISLAND LOCAL TRUST COMMITTEE BYLAW NO. 292

SCHEDULE 1

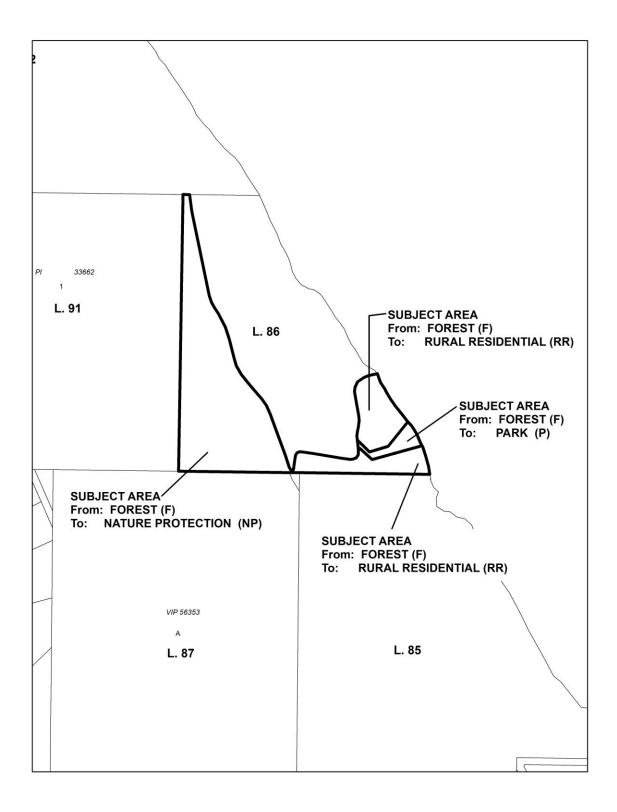
The Galiano Island Official Community Plan Bylaw No. 108, 1995, is amended as follows:

1. Schedule A, Section II, 1.4 Rural Residential is amended by inserting the following as a new Rural Residential policy, and by making such consequential numbering alterations to effect this change:

"For the properties described as District Lot 86, Galiano Island, Cowichan District, zoning shall establish a minimum average parcel area of 38 hectares, with a minimum average subdivision parcel area as low as 2 hectares (5 acres) on the Rural Residential designated portion of the lands and 20 hectares (49 acres) on the Forest designated portion of the lands, applicable only if the landowner provides land to be transferred to the Province of British Columbia, Penelakut Tribe, the Capital Regional District or other transferees designated in the Land Use Bylaw amendment, to be used for conservation, ecosystem protection, public parkland, community forest, or trails. Approval of any such rezoning shall be subject to the following conditions:

- the area of land to be transferred shall include all of the land designated Nature Protection and Park;
- ii) incorporation of a siting plan into the Land Use Bylaw identifying the location and area of the residential home plate, including driveways, on each lot in the proposed subdivision, sited in a manner that avoids sensitive ecosystems and hazardous lands, and minimizes extension of services; and
- iii) the registration of a s. 219 covenant granted to the LTC which restricts the layout and area of the future lots to provide for the contiguous clustering of lots in a manner that protects the integrity of forest ecosystems, surface water and groundwater supplies and minimizes the impact of residential services such as roads."

2. Schedule B (Land Use Designation) is amended for the lands legally described District Lot 86 Galiano Island, Cowichan District as depicted in the map below.



DRAFT

GALIANO ISLAND LOCAL TRUST COMMITTEE BYLAW NO. 293

A BYLAW TO AMEND GALIANO ISLAND LAND USE BYLAW NO. 127, 1999

The Galiano Island Local Trust Committee, being the Local Trust Committee having jurisdiction in respect of the Galiano Island Local Trust Area under the *Islands Trust Act*, enacts as follows:

1. Citation

This bylaw may be cited for all purposes as "Galiano Island Land Use Bylaw No. 127, 1999, Amendment No. 1, 2024".

- 2. Galiano Island Local Trust Committee Bylaw No. 127, cited as "Galiano Island Land Use Bylaw No. 127, 1999," is amended as follows:
 - 2.1 Section 5.4 Rural Residential Zone, by adding the following new subsection:

"On the lands zoned RR(e), despite 5.4.9 and 5.4.10, zoning shall establish a minimum average parcel area of 38 hectares, with a minimum average subdivision parcel area as low as 2 hectares for the RR(e) zoned portions applicable once the landowner provides the portions of the land legally described as District Lot 86, Galiano Island, Cowichan District that are zoned Nature Protection (NP) and Park (P) to be transferred to the Province of British Columbia, the Capital Regional District, or Penelakut Tribe, for use for conservation, ecosystem protection, public parkland, community forest, or trails."

2.2 Section 5.4 – Rural Residential Zone, by adding the following new subsection:

"On the lands zoned RR(e), in addition to the other regulations in Section 5.4, all buildings, structures and paved parking areas on each lot must be sited entirely within the area marked "Developable Area" designated on Plan 7 of Schedule D of this bylaw."

- 2.3 Schedule "B" Zoning Map, is amended by changing the zoning classification of Lot 86, Galiano Island, Cowichan District as shown on Plan No. 1 attached to and forming part of this bylaw, and by making such alterations to Schedule "B" to Bylaw No. 127 as are required to effect this change.
- 2.4 Schedule "D", is amended by adding 'Plan No. 7' as shown on Plan No. 2 attached to and forming part of this bylaw, and by making such alterations to Schedule "B" to Bylaw No.
 127 as are required to effect this change, and by making such alterations to Schedule "B" to Bylaw No. 127 as are required to effect this change.

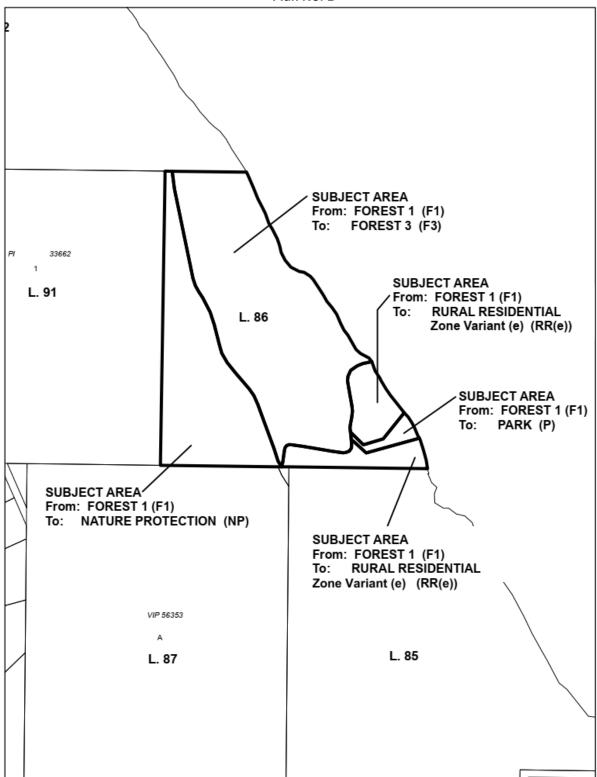
3. SEVERABILITY

If any provision of this Bylaw is for any reason held to be invalid by a decision of any Court of competent jurisdiction, the invalid provision must be severed from the Bylaw and the decision that such provision is invalid must not affect the validity of the remaining provisions of the Bylaw.

READ A FIRST TIME THIS		DAY OF		20
PUBLIC HEARING HELD THIS		DAY OF		20
[public hearing date should be co			e after first or sec	ond reading,
READ A SECOND TIME THIS		DAY OF		20
READ A THIRD TIME THIS		DAY OF		20
APPROVED BY THE EXECUTIVE CO	OMMITTEE OF THE	SLANDS TRUST	ГНІЅ	
		DAY OF		20
ADOPTED THIS		DAY OF		20
CHAIR		SECRETARY		

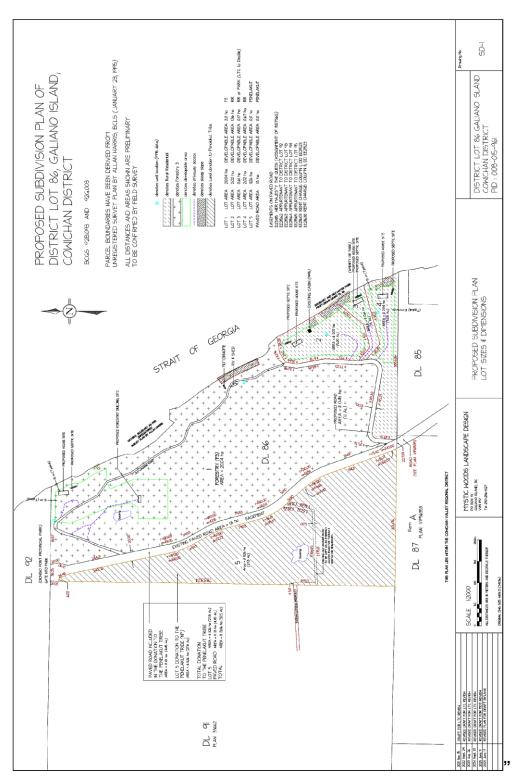
GALIANO ISLAND LOCAL TRUST COMMITTEE BYLAW NO. 293

Plan No. 1



GALIANO ISLAND LOCAL TRUST COMMITTEE BYLAW NO. 293

Plan No. 2"Plan No. 7 – x-referenced – Subsection 5.4.19





ISLANDS TRUST POLICY STATEMENT DIRECTIVES ONLY CHECKLIST

File No.: GL-RZ-2021.2 (Matheson-Bairstow)

Bylaws: 292 & 293

PURPOSE

To provide staff with the Directives Only Checklist to highlight issues addressed in staff reports and as a means to ensure Local Trust Committees address certain matters in their official community plans and regulatory bylaws, Island Municipalities address certain matters in their official community plans, and to reference any relevant sections of the Policy Statement.

POLICY STATEMENT

The Policy Statement is comprised of several parts. Parts I and II outline the purpose, the Islands Trust object, and Council's guiding principles. Parts III, IV and V contain the goals and policies relevant to ecosystem preservation and protection, stewardship of resources and sustainable communities.

There are three different kinds of policies within the Policy Statement as follows:

- Commitments of Trust Council which are statements about Council's position or philosophy on various matters;
- Recommendations of Council to other government agencies, non-government organizations, property owners, residents and visitors; and
- Directive Policies which direct Local Trust Committees and Island Municipalities to address certain matters.

DIRECTIVES ONLY CHECKLIST

The Policy Statement Directives Only Checklist is based on the directive policies from the Policy Statement (Consolidated April 2003) which require Local Trust Committees to address certain matters in their official community plans and regulatory bylaws and Island Municipalities to address certain a matters in their official community plans in a way that implements the policy of Trust Council.

Staff will use the Policy Statement Checklist (Directives Only) to review Local Trust Committee and Island Municipality bylaw amendment applications and proposals to ensure consistency with the Policy Statement. Staff will add the appropriate symbol to the table as follows:

- ✓ if the bylaw is consistent with the policy from the Policy Statement, or
- if the bylaw is inconsistent (contrary or at variance) with a policy from the Policy Statement, or

N/A if the policy is not applicable.

PART III: POLICIES FOR ECOSYSTEM PRESERVATION AND PROTECTION

CONSISTENT	No.	DIRECTIVE POLICY		
	3.1	Ecosystems		
✓	3.1.3	Local Trust Committees and Island Municipalities shall, in their official community plans and regulatory bylaws, address the identification and protection of the environmentally sensitive areas and significant natural sites, features and landforms in their planning area.		
N/A	3.1.4	Local Trust Committees and Island Municipalities shall, in their official community plans and regulatory bylaws, address the planning, establishment, and maintenance of a network of protected areas that preserve the representative ecosystems of their planning area and maintain their ecological integrity.		
N/A	3.1.5	Local Trust Committees and Island Municipalities shall, in their official community plans and regulatory bylaws, address the regulation of land use and development to restrict emissions to land, air and water to levels not harmful to humans or other species.		
	3.2	Forest Ecosystems		
N/A	3.2.2	Local Trust Committees and Island Municipalities shall, in their official community plans and regulatory bylaws, address the protection of unfragmented forest ecosystems within their local planning areas from potentially adverse impacts of growth, development, and land-use.		
	3.3	Freshwater and Wetland Ecosystems and Riparian Zones		
N/A	3.3.2	Local Trust Committees and Island Municipalities shall, in their official community plans and regulatory bylaws, address means to prevent further loss or degradation of freshwater bodies or watercourses, wetlands and riparian zones and to protect aquatic wildlife.		
	3.4	Coastal and Marine Ecosystems		
N/A	3.4.4	Local Trust Committees and Island Municipalities shall, in their official community plans and regulatory bylaws, address the protection of sensitive coastal areas.		
N/A	3.4.5	Local Trust Committees and Island Municipalities shall, in their official community plans and regulatory bylaws, address the planning for and regulation of development in coastal regions to protect natural coastal processes.		

PART IV: POLICIES FOR THE STEWARDSHIP OF RESOURCES

CONSISTENT	No.	DIRECTIVE POLICY		
	4.1	Agricultural Land		
N/A	4.1.4	Local Trust Committees and Island Municipalities shall, in their official community plans and regulatory bylaws, address the identification and preservation of agricultural land for current and future use.		
N/A	4.1.5	Local Trust Committees and Island Municipalities shall, in their official community plans and regulatory bylaws, address the preservation, protection, and encouragement of farming, the sustainability of farming, and the relationship of farming to other land uses.		
N/A	4.1.6	Local Trust Committees and Island Municipalities shall, in their official community plans and regulatory bylaws, address the use of adjacent properties to minimize any adverse affects on agricultural land.		
CONSISTENT	No.	DIRECTIVE POLICY		
N/A	4.1.7	Local Trust Committees and Island Municipalities shall, in their official community plans and regulatory bylaws, address the design of road systems and servicing corridors to avoid agricultural lands unless the need for roads outweighs agricultural considerations, in which case appropriate mitigation measures shall be required to derive a net benefit to agriculture.		
N/A	4.1.8	Local Trust Committees and Island Municipalities shall, in their official community plans and regulatory bylaws, address land uses and activities that support the economic viability of farms without compromising the agriculture capability of agricultural land.		
N/A	4.1.9	Local Trust Committees and Island Municipalities shall, in their official community plans and regulatory bylaws, address the use of Crown lands for agricultural leases.		
	4.2	Forests		
✓	4.2.6	Local Trust Committees and Island Municipalities shall, in their official community plans and regulatory bylaws, address the need to protect the ecological integrity on a scale of forest stands and landscapes.		
✓	4.2.7	Local Trust Committees and Island Municipalities shall, in their official community plans and regulatory bylaws, address the retention of large land holdings and parcel sizes for sustainable forestry use, and the location and construction of roads, and utility and communication corridors to minimize the fragmentation of forests.		
N/A	4.2.8	Local Trust Committees and Island Municipalities shall, in their official community plans and regulatory bylaws, address the designation of forest ecosystem reserves where no extraction will take place to ensure the preservation of native biological diversity.		
CONSISTENT	No.	DIRECTIVE POLICY		

	4.3	Wildlife and Vegetation		
	4.4	Freshwater Resources		
✓	4.4.2	Local Trust Committees and Island Municipalities shall, in their official community plans and regulatory bylaws, address measures that ensure neither the density nor intensity of land use is increased in areas which are known to have a problem with the quality or quantity of the supply of freshwater, water quality is maintained, and existing, anticipated and seasonal demands for water are considered and allowed for.		
N/A	4.4.3	Local Trust Committees and Island Municipalities shall, in their official community plans and regulatory bylaws, address measures that ensure water use is not to the detriment of in-stream uses		
	4.5	Coastal Areas and Marine Shorelands		
N/A	4.5.8	Local Trust Committees and Island Municipalities shall, in their official community plans and regulatory bylaws, address the needs and locations for marine dependent land uses.		
N/A	4.5.9	Local Trust Committees and Island Municipalities shall, in their official community plans and regulatory bylaws, address the compatibility of the location, size and nature of marinas with the ecosystems and character of their local planning areas.		
N/A	4.5.10	Local Trust Committees and Island Municipalities shall, in their official community plans and regulatory bylaws, address the location of buildings and structures so as to protect public access to, from and along the marine shoreline and minimize impacts on sensitive coastal environments.		
N/A	4.5.11	Local Trust Committees and Island Municipalities shall, in their official community plans and regulatory bylaws, address opportunities for the sharing of facilities such as docks, wharves, floats, jetties, boat houses, board walks and causeways.		
	4.6	Soils and Other Resources		
N/A	4.6.3	Local Trust Committees and Island Municipalities shall, in their official community plans and regulatory bylaws, address the protection of productive soils.		

PART V: POLICIES FOR SUSTAINABLE COMMUNITIES

CONSISTENT	No.	DIRECTIVE POLICY		
	5.1	Aesthetic Qualities		
N/A	5.1 3	Local Trust Committees and Island Municipalities shall, in their official community plans and regulatory bylaws, address the protection of views, scenic areas and distinctive features contributing to the overall visual quality and scenic value of the Trust Area.		
	5.2	Growth and Development		
N/A	5.2.3	Local Trust Committees and Island Municipalities shall, in their official community plans and regulatory bylaws, address policies related to the aesthetic, environmental and social impacts of development.		
N/A	5.2.4	Local Trust Committees and Island Municipalities shall, in their official community plans and regulatory bylaws, address any potential growth rate and strategies for growth management that ensure that land use is compatible with preservation and protection of the environment, natural amenities, resources and community character.		
✓	5.2.5	Local Trust Committees and Island Municipalities shall, in their official community plans and regulatory bylaws, address means for achieving efficient use of the land base without exceeding any density limits defined in their official community plans.		
N/A	5.2.6	Local Trust Committees and Island Municipalities shall, in their official community plans and regulatory bylaws, address the identification of areas hazardous to development, including areas subject to flooding, erosion or slope instability, and strategies to direct development away from such hazards.		
	5.3	Transportation and Utilities		
N/A	5.3.4	Local Trust Committees and Island Municipalities shall, in their official community plans and regulatory bylaws, address the development of a classification system of rural roadways, including scenic or heritage road designations, in recognition of the object of the Islands Trust.		
N/A	5.3.5	Local Trust Committees and Island Municipalities shall, in their official community plans and regulatory bylaws, address the impacts of road location, design, construction and systems.		
N/A	5.3.6	Local Trust Committees and Island Municipalities shall, in their official community plans and regulatory bylaws, address the designation of areas for the landing of emergency helicopters.		
N/A	5.3.7	Local Trust Committees and Island Municipalities shall, in their official community plans and regulatory bylaws, address the development of land use patterns that encourage establishment of bicycle paths and other local and inter-community transportation systems that reduce dependency on private automobile use.		
	5.4	Disposal of Waste		
N/A	5.4.4	Local Trust Committees and Island Municipalities shall, in their official community plans and regulatory bylaws, address the identification of acceptable locations for the disposal of solid waste.		
CONSISTENT	No.	DIRECTIVE POLICY		

	5.5	Recreation		
N/A	5.5.3	Local Trust Committees and Island Municipalities shall, in their official community plans and regulatory bylaws, address the prohibition of destination gaming facilities such as casinos and commercial bingo halls.		
N/A	5.5.4	Local Trust Committees and Island Municipalities shall, in their official community plans and regulatory bylaws, address the location and type of recreational facilities so as not to degrade environmentally sensitive areas, and the designation of locations for marinas, boat launches, docks and anchorages so as not to degrade sensitive marine or coastal areas.		
N/A	5.5.5	Local Trust Committees and Island Municipalities shall, in their official community plans and regulatory bylaws, address the identification of sites providing safe public access to beaches, the identification and designation of areas of recreational significance, and the designation of locations for community and public boat launches, docks and anchorages.		
N/A	5.5.6	Local Trust Committees and Island Municipalities shall, in their official community plans and regulatory bylaws, address the identification and designation of areas for low impact recreational activities and discourage facilities and opportunities for high impact recreational activities.		
N/A	5.5.7	Local Trust Committees and Island Municipalities shall, in their official community plans and regulatory bylaws, address the planning for bicycle, pedestrian and equestrian trail systems.		
	5.6	Cultural and Natural Heritage		
N/A	5.6.2	Local Trust Committees and Island Municipalities shall, in their official community plans and regulatory bylaws, address the identification, protection, preservation and enhancement of local heritage.		
✓	5.6.3	Local Trust Committees and Island Municipalities shall, in their official community plans and regulatory bylaws, address the preservation and protection of the heritage value and character of historic coastal settlement patterns and remains.		
	5.7	Economic Opportunities		
N/A	5.7.2	Local Trust Committees and Island Municipalities shall, in their official community plans and regulatory bylaws, address economic opportunities that are compatible with conservation of resources and protection of community character.		
	5.8	Health and Well-being		
N/A	5.8.6	Local Trust Committees and Island Municipalities shall, in their official community plans and regulatory bylaws, address their community's current and projected housing requirements and the long-term needs for educational, institutional, community and health-related facilities and services, as well as the cultural and recreational facilities and services.		

	POLICY STATEMENT COMPLIANCE
✓	In compliance with Trust Policy
	Not in compliance with Trust Policy for the following reasons: